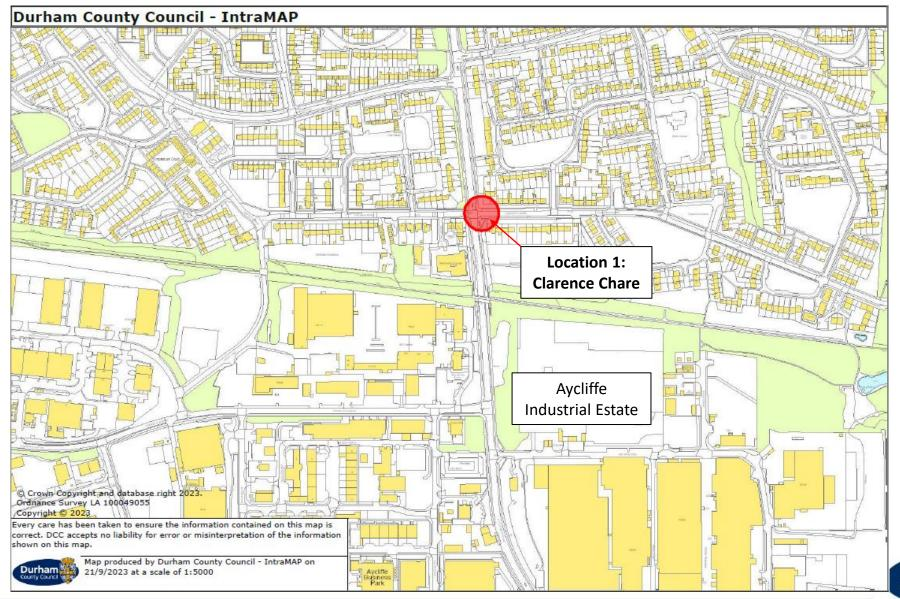
Newton Aycliffe Parking & Waiting Restrictions Traffic Regulation Amendment Order 2023

Highways Committee 20th October 2023



Location Plan of Proposals and Associated Buildings





Location 1 – Clarence Chare – Proposals Locations

Site Photo – Taken Oct **2022**



Vehicles parked immediately on the junction obstruct access/egress and restrict visibility for approaching road users.



Site Photo – Taken Oct **2022**





Location 1 – Clarence Chare – Proposals Locations

Site Photo – Taken **Aug 2023**

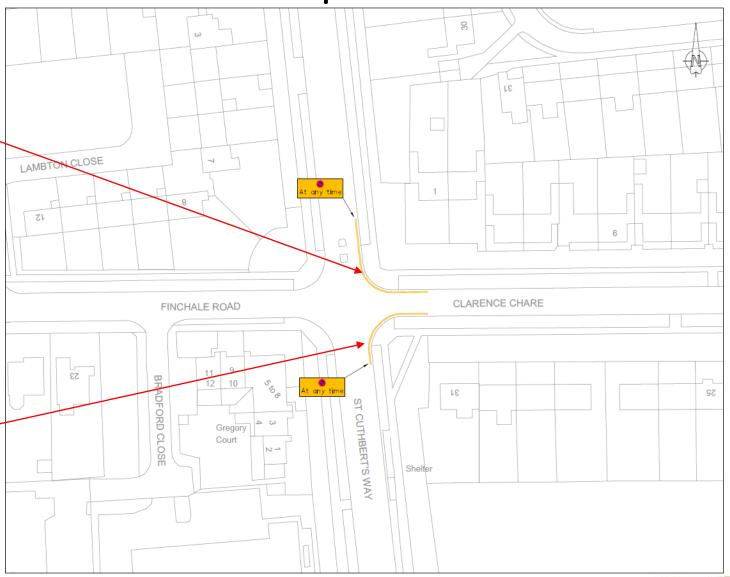


Proposals will ensure clear visibility is maintained for all approaching road users.

Site Photo – Taken Aug 2023

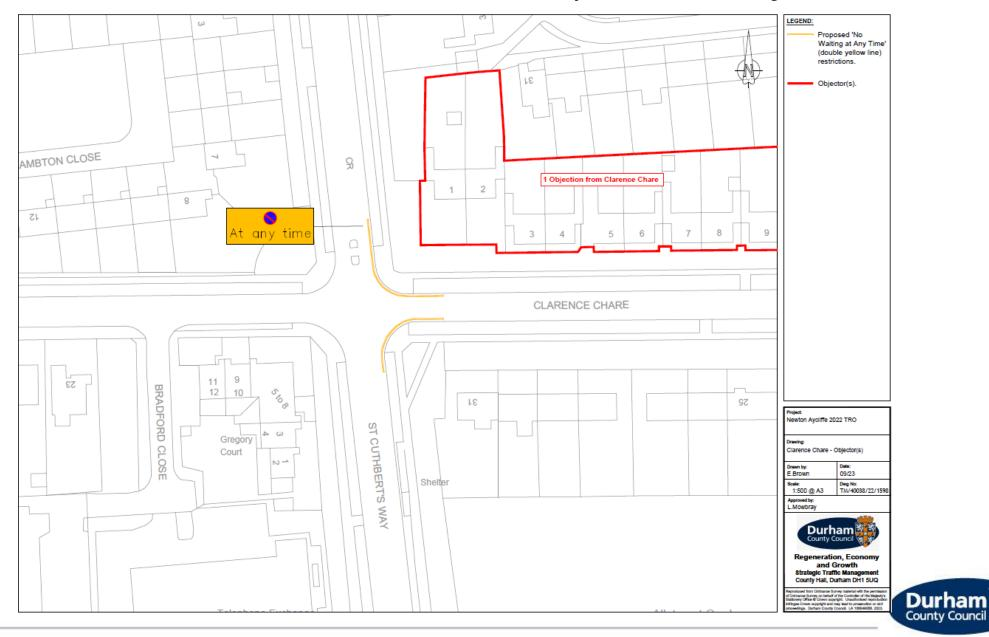


Restrictions will maintain available space for improved manoeuvrability and access/egress of larger vehicles.

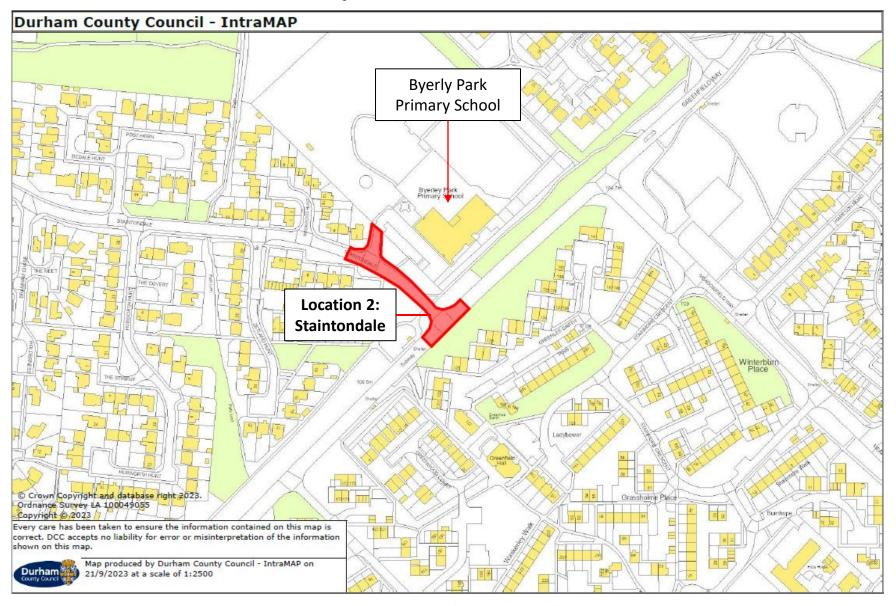




Location 1 – Clarence Chare – Proposals & Objectors



Location Plan of Proposals and Associated Buildings



Location 2 – Staintondale – Proposals Location

Site Image – Taken May **2023**

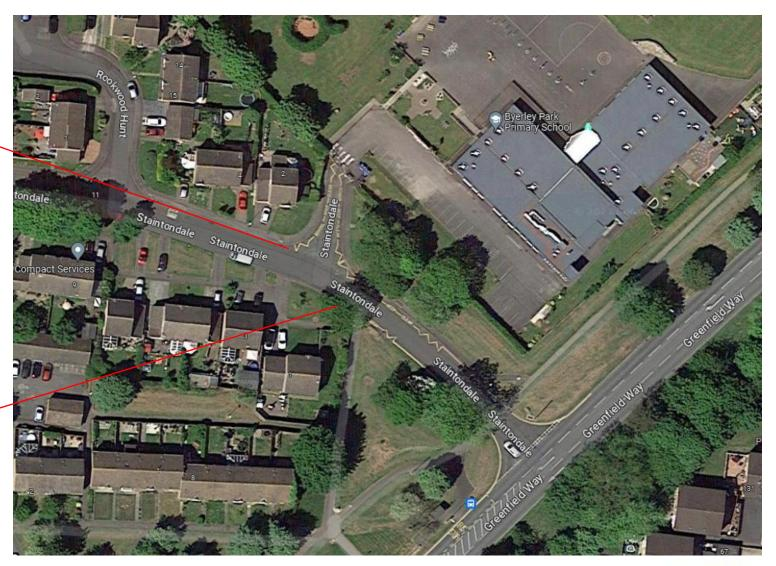


Concerns have been raised that that existing restrictions do not protect the school's access sufficiently.

Site Image – Taken May **2023**

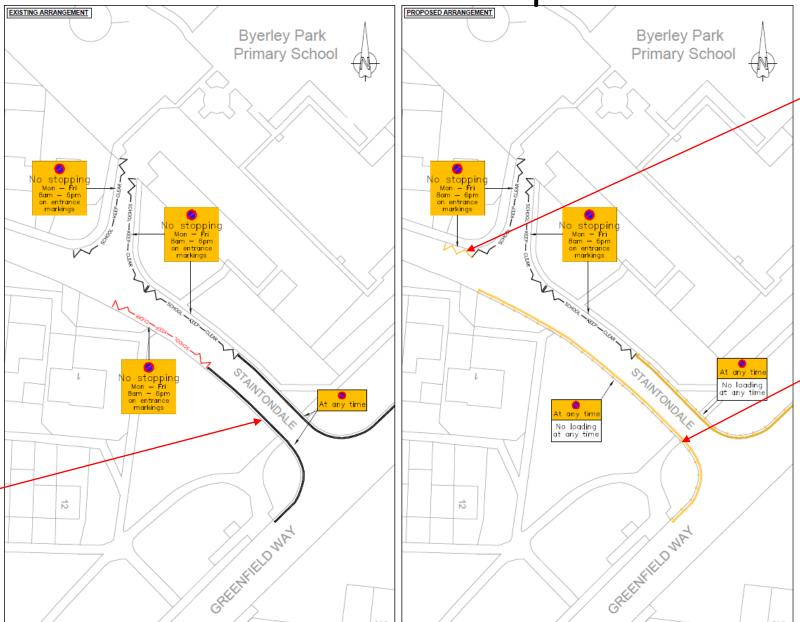


Advisory 'keep clear' markings previously introduced, extending from existing restrictions, to deter obstructive parking.





Location 2 – Staintondale – Proposals Locations



Proposed restrictions will sufficiently cover the access to Byerly Park Primary School to improve visibility for all approaching road users.

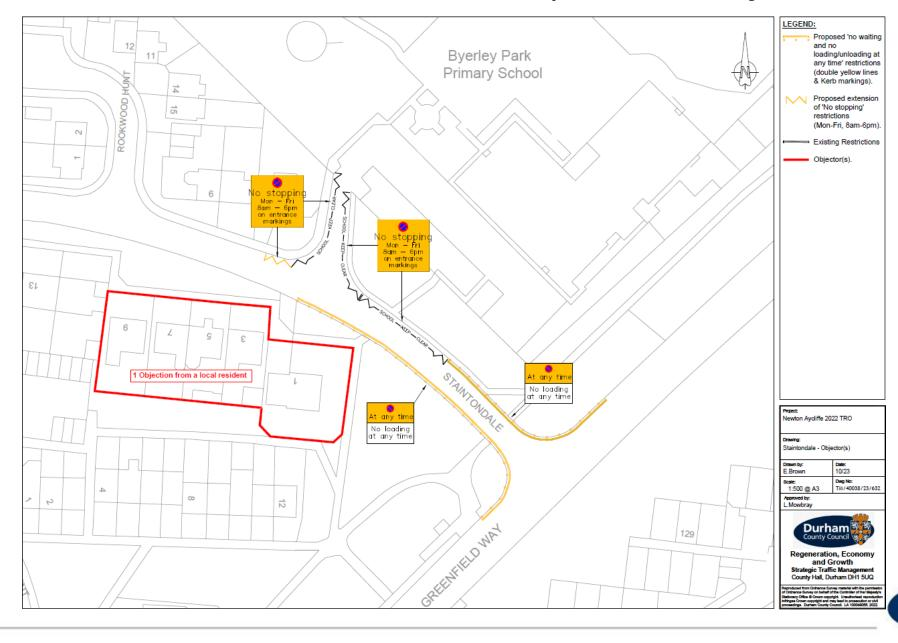
Proposed 'no waiting and no loading/unloading at any time' restrictions will permit vehicles to board/alight passengers for a brief period but will prevent prolonged waiting & loading for improved traffic flow via Staintondale.



Existing 'no waiting at any time' restrictions currently permit loading/unloading.

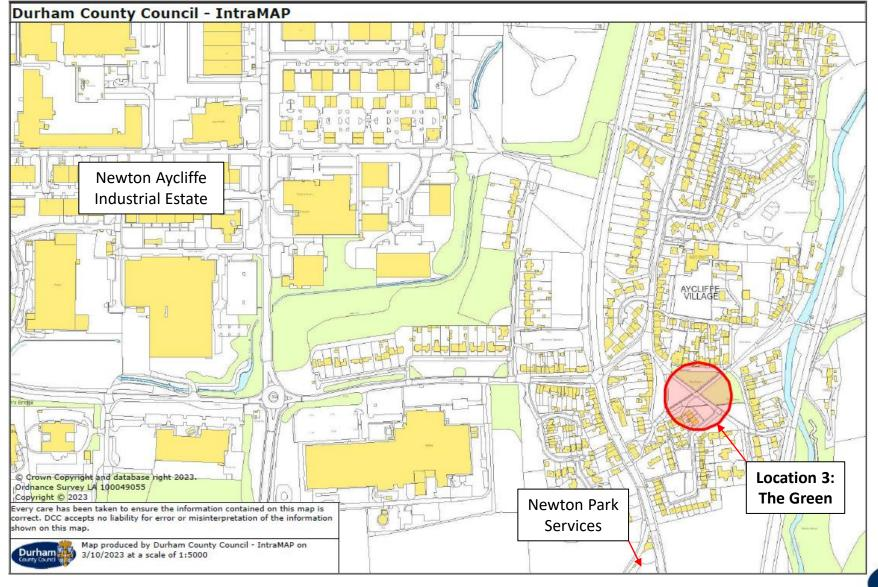
Vehicles have begun to abuse the 'grace period' associated with this restriction for enforcement which has resulted in prolonged periods of obstruction.

Location 2 – Staintondale – Proposals & Objectors





Location Plan of Proposals and Associated Buildings



Location 3 – The Green – Proposals Location



Site Photo – Provided June **2022**



Vehicles parked immediately on the crossroad restrict access, egress & visibility.

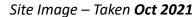
Site Photo – Provided June **2022**



Vehicles parked immediately on the crossroad restrict access, egress & visibility.



Location 3 – The Green – Proposals Locations



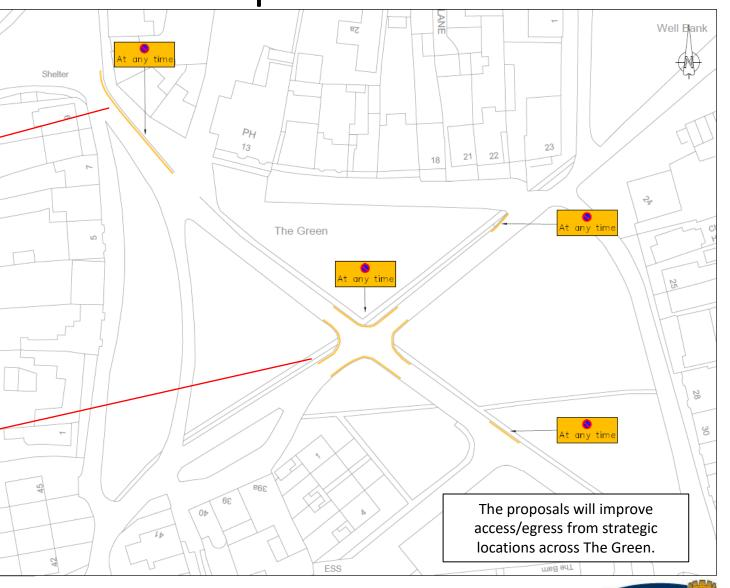


Restrictions will maintain unobstructed access via major junction into The Green.

Site Image – Taken Oct 2023

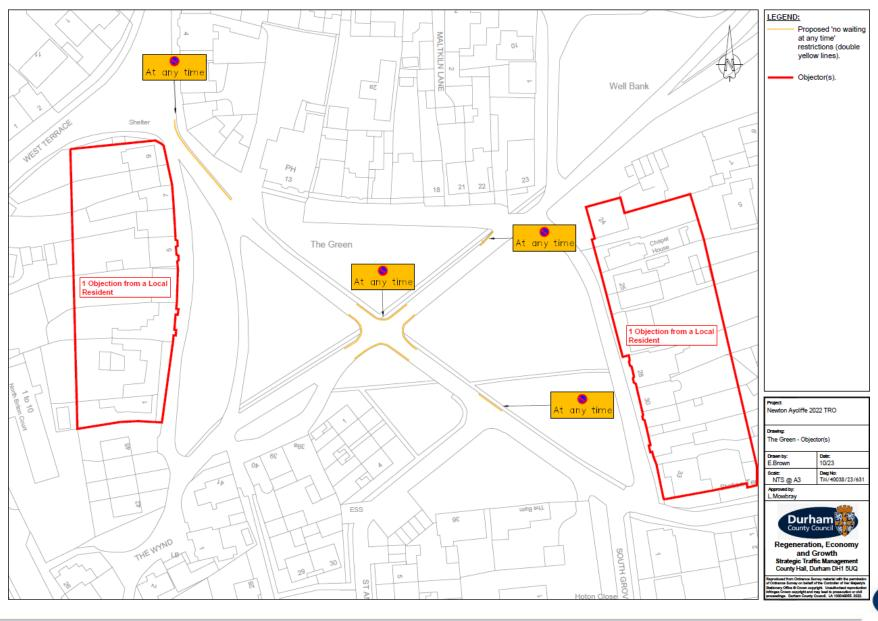


Restrictions will maintain visibility for all road users approaching the crossroads.





Location 3 – The Green – Proposals & Objectors





Durham County Council - Summary

Location 1 – Clarence Chare – To introduce 'no waiting at any time' restrictions (double yellow lines) either side of the junction from St Cuthbert's Way into Clarence Chare to improve access/egress and visibility for all road users.

Location 2 – Staintondale - to introduce 'no waiting and no loading/unloading at any time' restrictions & extend existing 'no stopping' restrictions to improve road safety adjacent to Byerly Park Primary School.

Location 3 – The Green - To introduce 'no waiting at any time' restrictions to improve access/egress and visibility for all road users.

Recommendation

Officers recommend that the Committee resolves to set aside the objection/s and endorse the proposal, in principle, which will then guide the Corporate Director in the exercise of delegated decision making.

Any questions?

